

# **Yuba Water Agency**

Yesterday, Today and Tomorrow

### Yuba Water Agency





### Why We Were Created

- Farmers were over-drafting the groundwater aquifer resulting in an unreliable water supply
- Flooding in Linda (1950) and Yuba City (1955)
- State pursued Oroville and the feds pursued Folsom, but no action to control the Yuba.



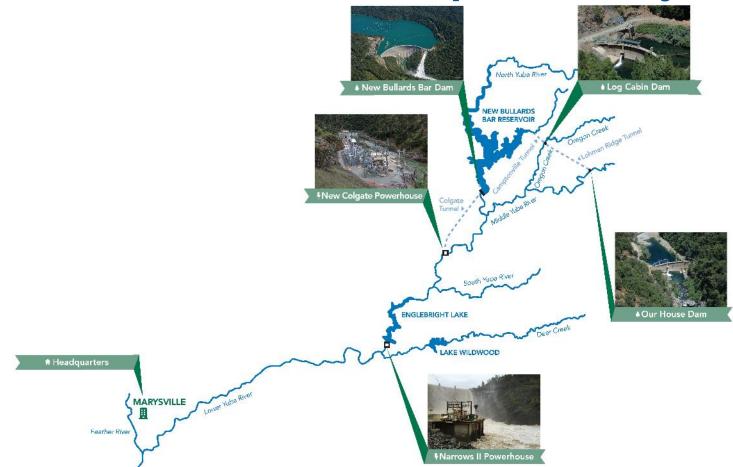


## **Agency Missions**

- Reducing Flood Risk
- Ensuring a Sustainable Water Supply
- Hydropower Generation
- Fisheries Protection and Enhancement
- Recreation at New Bullards Bar





### The Yuba River Development Project





#### **New Bullards Bar Dam and Reservoir**







#### **New Bullards Bar Dam and Reservoir**

- Provides 170,000 acre feet of flood storage
- Stores 966,000 acre feet of water for beneficial, environmental and recreational purposes
- 5<sup>th</sup> tallest dam in the U.S. at 645 feet high
- Provides water supply for 8 irrigation districts, resulting in a reliable groundwater aquifer (the sole source of municipal water supply for 80% of Yuba's population)



### **New Colgate Powerhouse**







### **Colgate and Narrows Powerhouses**

- Colgate Units 1 & 2 produce 340 MW of power
- Narrows 2 produces 55 MW of power
- The revenue from these powerhouses fund our operations and other efforts to accomplish our missions





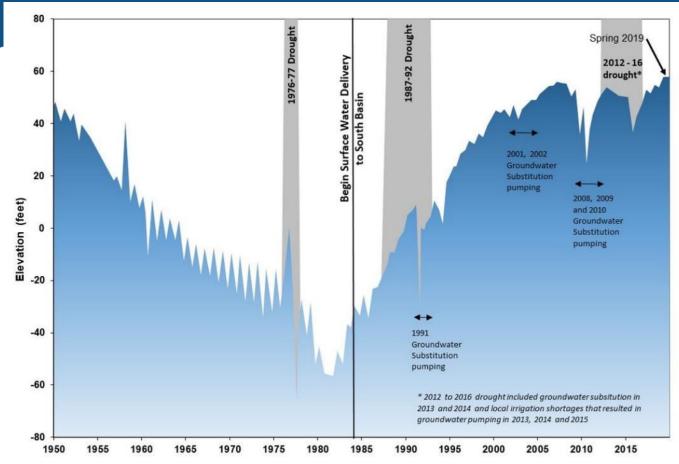
### Reinvesting into Yuba County







### **Groundwater Stability**



Groundwater Elevations: Brophy Water District Well







## Reducing Flood Risk



#### Marysville Ring Levee







### The Yuba Accord

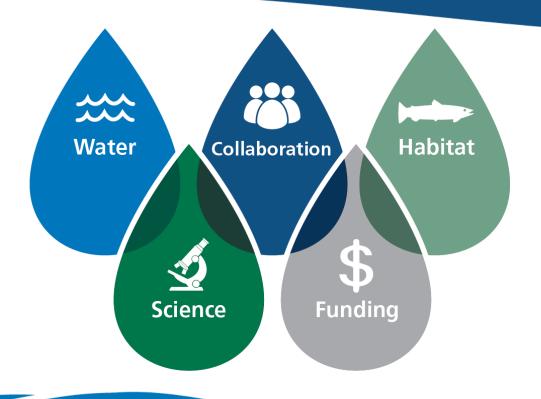








## **Voluntary Agreements**







## Relicensing








### Secondary Spillway at New Bullards Bar








#### **Forest and Watershed Health**



Blue Forest Conservation
\*Forest Resilience Bond







## **Community Development & Grants**





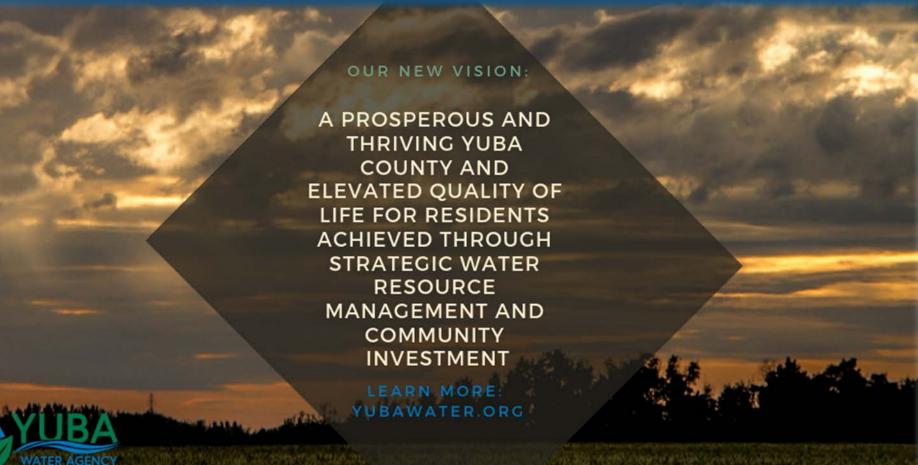
## **Community Development & Grants**







### Our Future is so Bright!





# **Yuba Water Agency**

Questions?