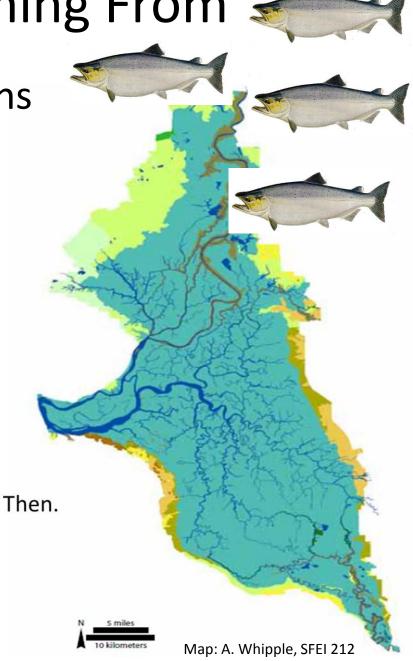
## A Reconciliation Approach to Species Conservation

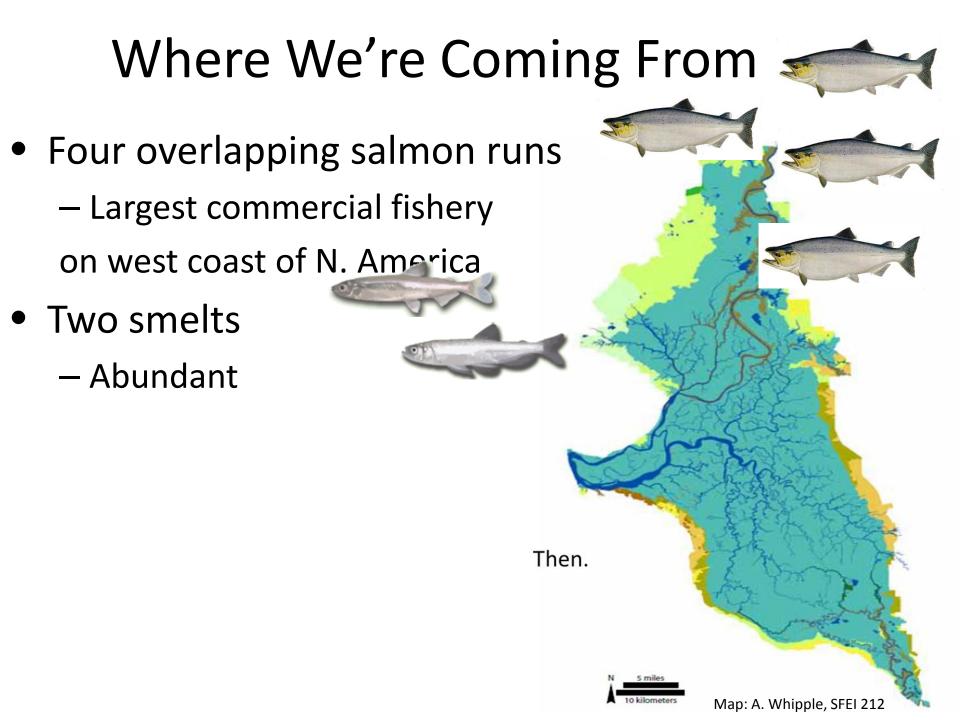
#### John Durand Center for Watershed Sciences University of California, Davis

Water Education Foundation Executive Briefing March 25, 2015

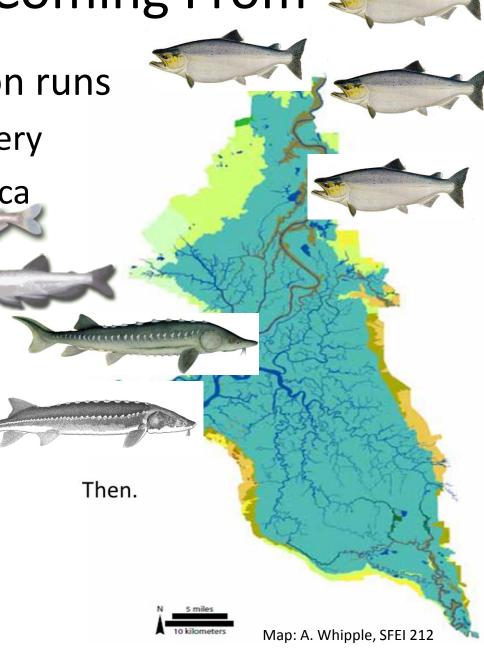
Four overlapping salmon runs

 Largest commercial fishery
 on west coast of N. America






- Four overlapping salmon runs
  - Largest commercial fishery
  - on west coast of N. America
- Two smelts
   Abundant
- Two sturgeon
  - Moderate fisheries



- Four overlapping salmon runs

   Largest commercial fishery
   on west coast of N. America
- Two smelts
   Abundant
- Two sturgeon
   Substantial fishery
- One endemic sunfish
  - Abundant



- Four overlapping salmon runs

   Largest commercial fishery
   on west coast of N. America
- Two smelts
   Abundant
  - Abundant
- Two sturgeon
  - Substantial fishery
- One endemic sunfish
  - Abundant
- Suite of radiated minnows
  - Abundant

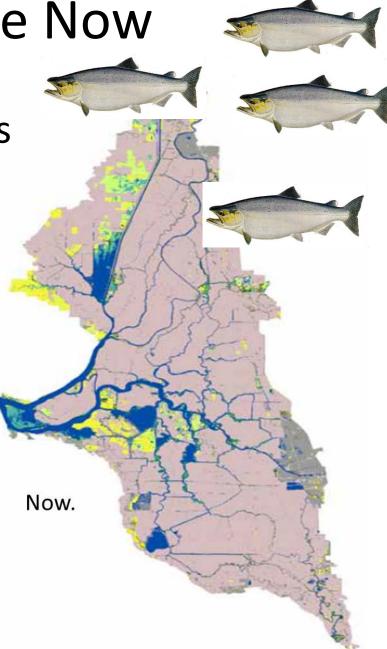
- Four overlapping salmon runs

   Largest commercial fishery
   on west coast of N. America
- Two smelts
  - Abundant
- Two sturgeon
  - Substantial fishery
- One endemic sunfish
  - Abundant
- Suite of radiated minnows
  - Abundant
- Bay Shrimp
  - Substantial fishery

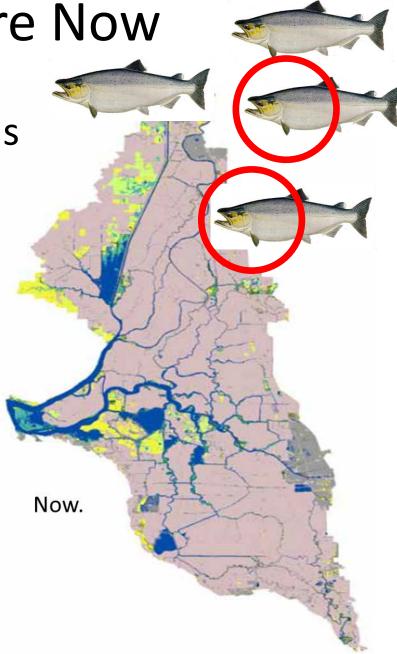
- Four overlapping salmon runs
  - Largest commercial fishery
  - on west coast of N. America
- Two smelts
  - Abundant
- Two sturgeon
  - Substantial fishery
- One endemic sunfish
  - Abundant
- Suite of radiated minnows
  - Abundant
- Bay Shrimp
  - Substantial fishery
- Naturalized striped bass
  - Substantial sport fishery



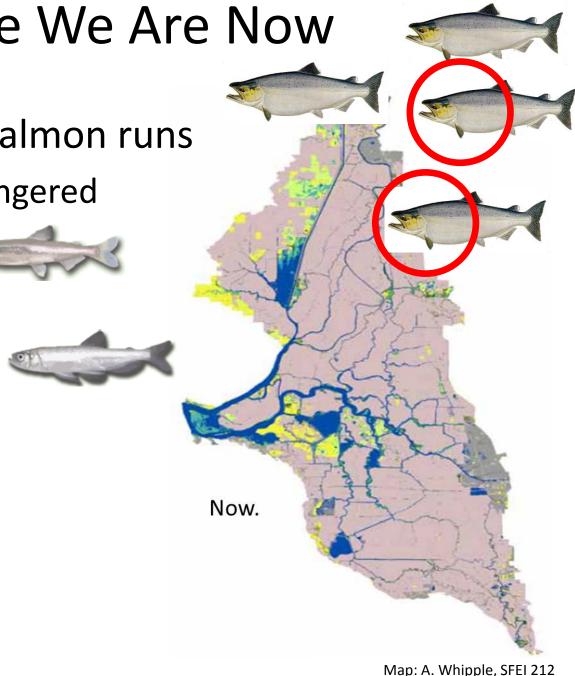
• Four overlapping salmon runs



Four overlapping salmon runs
 In decline or endangered



- Four overlapping salmon runs In decline or endangered
- Two smelts



- Four overlapping salmon runs
   In decline or endangered
- Two smelts
  - Functionally extinct or endangered

Now.

Now.

- Four overlapping salmon runs
   In decline or endangered
- Two smelts
  - Functionally extinct or endangered
- Two sturgeon

Now.

- Four overlapping salmon runs
   In decline or endangered
- Two smelts
  - Functionally extinct or endangered
- Two sturgeon

- In decline or endangered

Now.

- Four overlapping salmon runs
   In decline or endangered
- Two smelts
  - Functionally extinct or endangered
- Two sturgeon
  - In decline or endangered
- One endemic sunfish

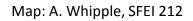
Now.

- Four overlapping salmon runs
   In decline or endangered
- Two smelts
  - Functionally extinct or endangered
- Two sturgeon
  - In decline or endangered
- One endemic sunfish
  - Functionally extinct

- Four overlapping salmon runs
   In decline or endangered
- Two smelts
  - Functionally extinct or endangered
- Two sturgeon
  - In decline or endangered
- One endemic sunfish
   Functionally extinct
- Suite of radiated minnows



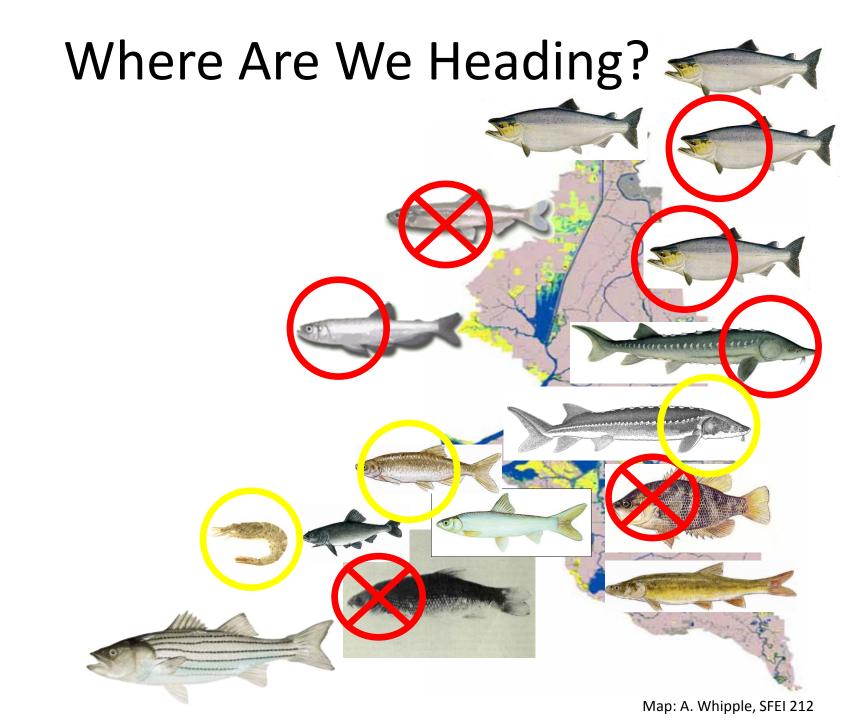
- Four overlapping salmon runs
  - In decline or endangered
- Two smelts
  - Functionally extinct or endangered
- Two sturgeon
  - In decline or endangered
- One endemic sunfish
  - Functionally extinct
- Suite of radiated minnows
  - Extinct, stable or in decline



- Four overlapping salmon runs
  - In decline or endangered
- Two smelts
  - Functionally extinct or endangered
- Two sturgeon
  - In decline or endangered
- One endemic sunfish
  - Functionally extinct
- Suite of radiated minnows
  - Extinct to vulnerable
- Bay Shrimp

- Four overlapping salmon runs
  - In decline or endangered
- Two smelts
  - Functionally extinct or endangered
- Two sturgeon
  - In decline or endangered
- One endemic sunfish
  - Functionally extinct
- Suite of radiated minnows
  - Extinct to vulnerable
- Bay Shrimp
  - Fishery exhausted

- Four overlapping salmon runs
  - In decline or endangered
- Two smelts
  - Functionally extinct or endangered
- Two sturgeon
  - In decline or endangered
- One endemic sunfish
  - Functionally extinct
- Suite of radiated minnows
  - Extinct to vulnerable
- Bay Shrimp
  - Fishery exhausted
- Striped Bass
  - In decline




#### And how did we get here?

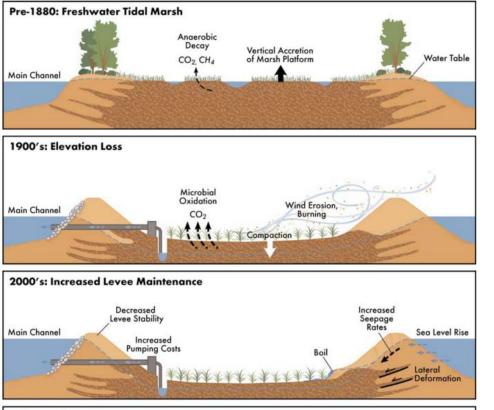
• Deposition of Mining Sediment




• Levee Construction




• Subsidence



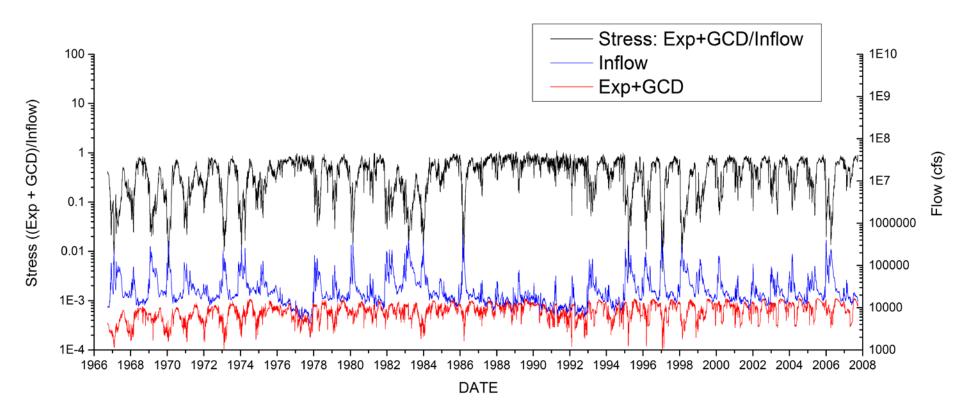





• Reclamation of Intertidal Regions



• Drought



#### Flow Regime Shifts



Top of California Aqueduct

- Nutrients & Toxins
  - WWTF
  - Non-point
  - Agriculture
  - Legacy



• Alien Species

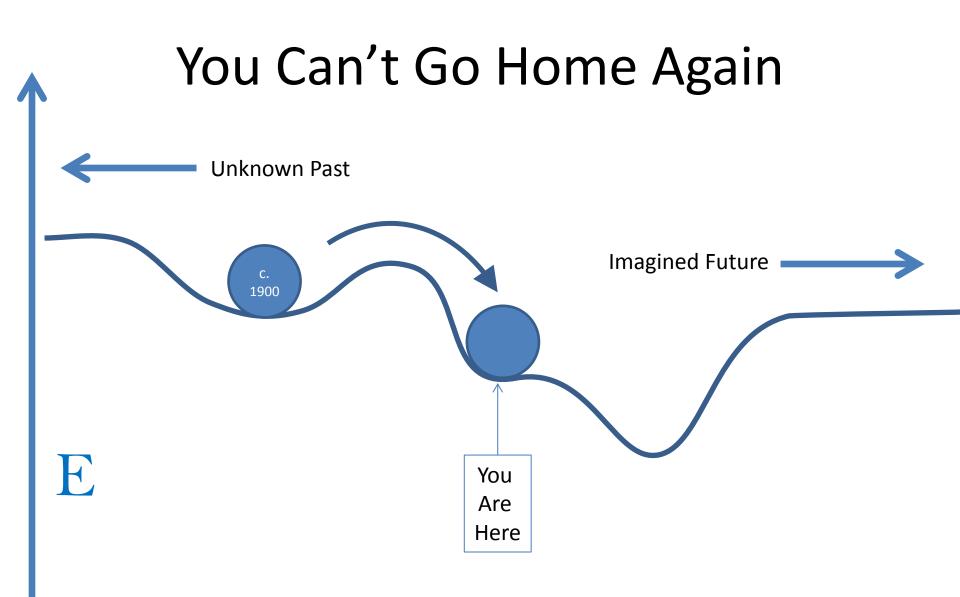




## The Upshot:

- Reduced habitat
- Reduced food
- Unfavorable conditions

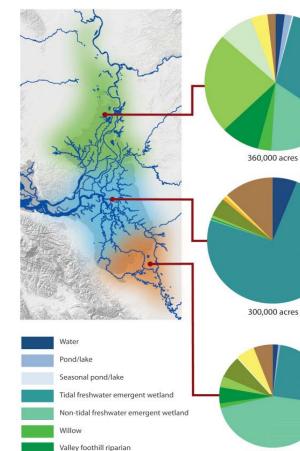
- -> Recruitment failures
- -> Lost migratory corridors
- -> Alien paradise



#### What Does an "Imagined Future" Look Like?



#### Looking to the Past



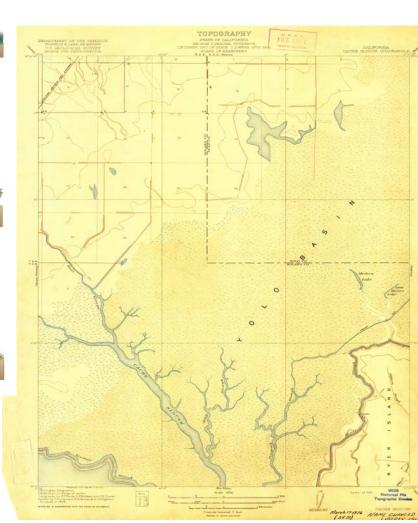
W------

120,000 acres

South Delta: distributary rivers

Central Delta: tidal islands

North Delta: flood basins

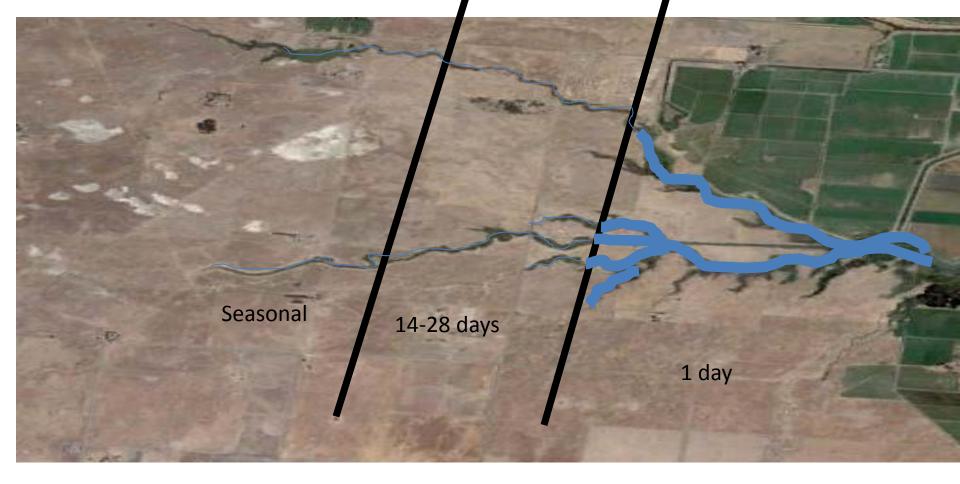


#### Naturalistic Slough Function

Storm flow exchange

Spring tidal exchange limit

Daily tidal exchange limit

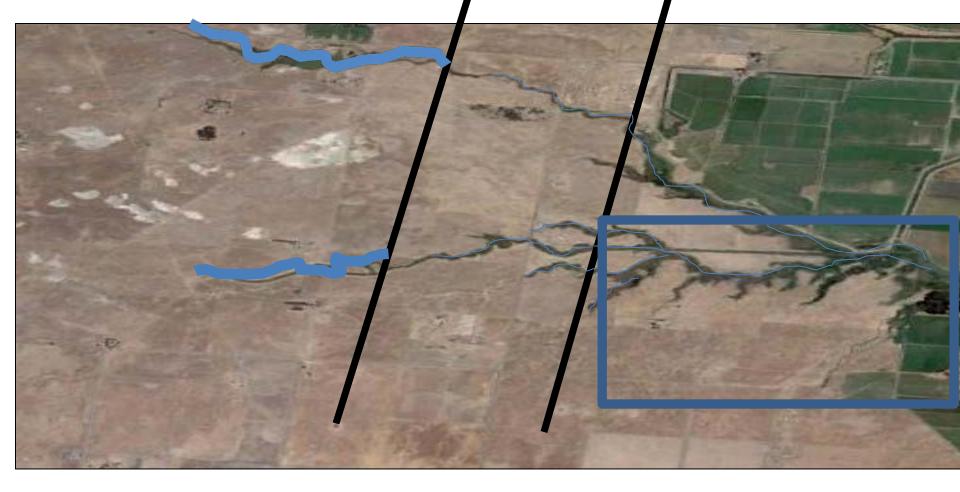


#### Constraints

Storm flow exchange

Spring tidal exchange limit

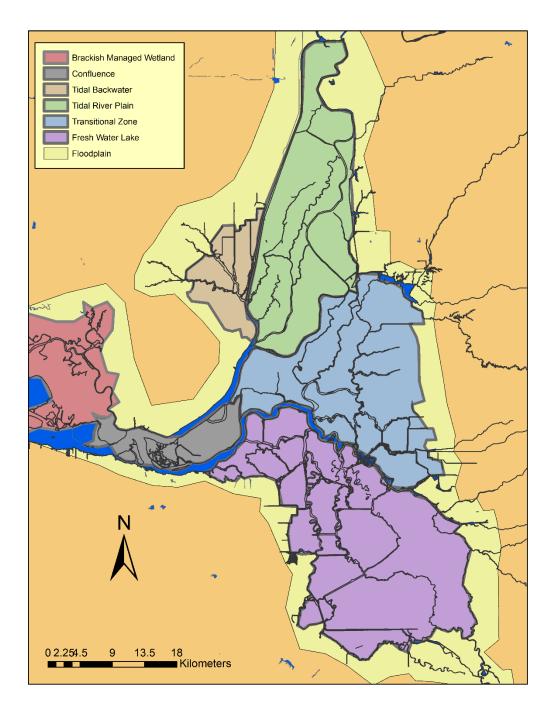
Daily tidal exchange limit



• Postage stamp approach may not scale up



Regional Strategies



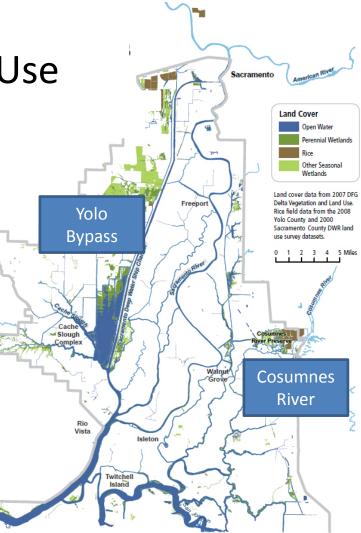
- Regional Strategies
- Water Management Changes
  - Agriculture
  - Export
  - Flood control
  - Species-specific closures

#### • Regional Strategies

- Water Management Changes
  - Environmental Management
    - Salinity
    - Residence Time
    - Connectivity

- Regional Strategies
- Water Management Changes
- Habitat Construction/Multiple Use
  - Floodplains

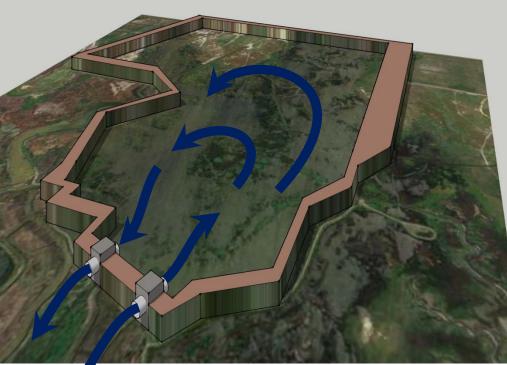




- Regional Strategies
- Water Management Changes
- Habitat Construction/Multiple Use
  - Floodplains
  - Ponds/

Managed Wetlands

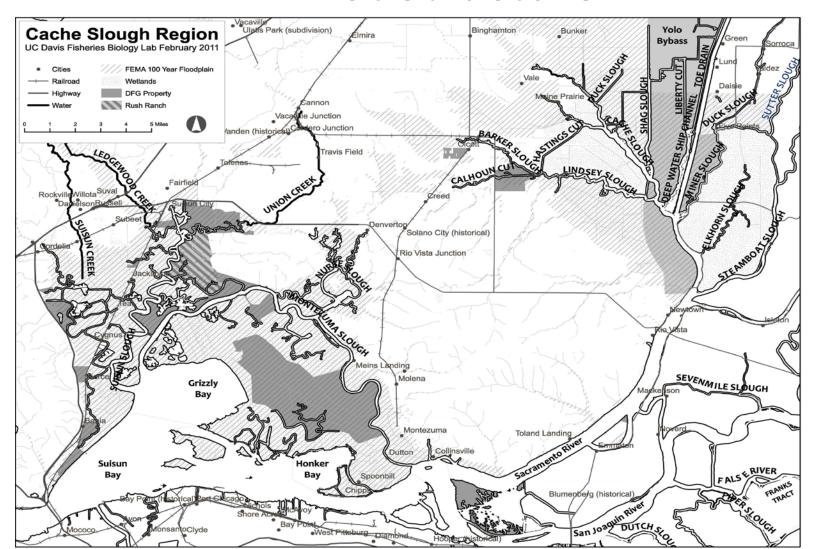




- Regional Strategies
- Water Management Changes
- Habitat Construction/Multiple Use
  - Floodplains
  - Ponds
  - Managed Wetlands
  - Levees/Gates




#### Mimicry of Nature in Function, if Not Structure



#### The Co-Equal Goals







https://watershed.ucdavis.edu/

UCDAVIS JOHN MUIR INSTITUTE OF THE ENVIRONMENT

John Durand, Ph.D. jrdurand@udavis.edu 530-601-3001

Photo: Denise DeCarion