Extreme Drought -Impacts on Small Water Systems in California

Betsy Lichti, P.E. State Water Resources Control Board Division of Drinking Water

September 2, 2015



California Environmental Protection Agency



2015 Drought Response in CA

- Emergency Conservation Regulations
- Curtailments of Water Rights
- Mandatory Groundwater Management Programs
- Drought Emergency Funding Programs
- Small Water System Assistance

Emergency Conservation Regulations

State Water Board Adopts Emergency Regulation in July 2014 - modified and re-adopted in March 2015

Governor Issues Executive Order April 1, 2015

Requires State Water Board to impose 25 percent reduction in potable urban usage (2013 baseline)

State Water Board Adopts Modified Emergency Regulation in May 2015





Emergency Conservation Regulations

Prohibited specific water uses

- Ornamental turf in public medians
- Landscaping of newly constructed homes
- Use for decorative fountains, washing sidewalks, etc.

Conservation by Urban Water Suppliers

- 8% to 36% reduction required
- □25% Reduction for Smaller Suppliers
- Reporting Requirements
 - Monthly & Annually



SWRCB: Water Rights Curtailments USBR: Reduced Allocations

- **2014**
 - SWRCB- <u>22 CWS</u> w/Post-1914 water rights curtailed
 - USBR: 50% allocation for M&I Users
- **2015**
 - SWRCB- <u>Pre</u>-1914 water rights curtailed
 - USBR: 25% allocation for M&I Users (Initial)
 - Increased to >50% allocation


Issue - What is a reliable water supply during extreme droughts for systems relying solely on surface water rights?

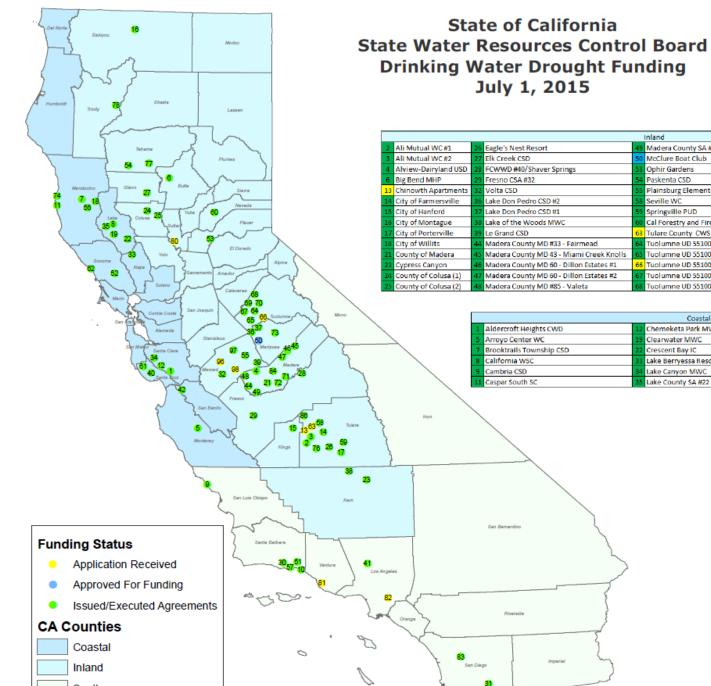
Drought Emergency Funding

2014 - \$15 M authorized for drought emergencies

2015 - \$19 M authorized

- \$4 M for interim water supplies
- \$15 M for drought emergencies
- Can fund:
 - Bottled Water
 - Well Repair, Rehabilitation and Replacement
 - Hauled Water
 - Emergency Interties
 - Treatment





Southern



	inland						
2	Ali Mutual WC #1	26	Eagle's Nest Resort	49	Madera County SA #14 - Chuk Chanse	69	Tuolumne UD 5510013 #3
3	Ali Mutual WC #2	27	Elk Creek CSD	50	McClure Boat Club	70	Twain Harte CSD
4	Alview-Dairyland USD	28	FCWWD #40/Shaver Springs	53	Ophir Gardens	71	Valley Teen Ranch #1
6	Big Bend MHP	29	Fresno CSA #32	54	Paskenta CSD	72	Valley Teen Ranch #2
13	Chinowth Apartments	32	Volta CSD	55	Plainsburg Elementary School	73	Whispering Pines Apartments
14	City of Farmersville	36	Lake Don Pedro CSD #2	58	Seville WC	76	London CSD
15 (City of Hanford	37	Lake Don Pedro CSD #1	59	Springville PUD	77	Paskenta CSD (2)
16	City of Montague	38	Lake of the Woods MWC	60	Cal Forestry and Fire Protection	78	Lewiston Park MWC
17	City of Porterville	39	Le Grand CSD	63	Tulare County CWS - Visalia	80	Robbins (Sutter County WWD #1)
18	City of Willits	44	Madera County MD #33 - Fairmead	64	Tuolumne UD 5510001 #1	84	Madera USD (Dixieland Elementary)
21	County of Madera	45	Madera County MD 43 - Miami Creek Knolls	65	Tuolumne UD 5510001 #2	86	Tulare County
23	Cypress Canyon	46	Madera County MD 60 - Dillon Estates #1	66	Tuolumne UD 5510003 #1	96	Hillview WC - Oakhurst/Sierra Lakes
24	County of Colusa (1)	47	Madera County MD 60 - Dillon Estates #2	67	Tuolumne UD 5510013 #1	97	Hillview WC - Raymond
25	County of Colusa (2)	48	Madera County MD #85 - Valeta	68	Tuolumne UD 5510013 #2	98	Hillview WC - Raymond (2)

Coastal								
1 Aldercroft Heights CWD	12 Chemeketa Park MWC	40 Lompico County WD						
5 Arroyo Center WC	19 Clearwater MWC	42 Los Madrones MWC						
7 Brooktrails Township CSD	22 Crescent Bay IC	52 Mt Taylor MHP						
8 California W5C	33 Lake Berryessa Resort ID	56 Redwood Valley CWD						
9 Cambria CSD	34 Lake Canyon MWC	61 Summit MWC						
11 Caspar South SC	35 Lake County SA #22 - Mt. Hannah	62 Timber Cove CWD						
		74 Woodside RV Park						

	Southern							
10	Carpinteria Valley WD							
30	Goleta WD							
31	Guatay MBC							
41	Los Angeles Residential CF							
51	Montecito WD							
57	Santa Barbara WD							
81	Cloverdale MWC							
82	City of Pico Rivera							
83	Western Water Conser. (Ramona Well 3)							

	Regional Totals								
Inland	Coastal	Southern							
1	0	0	1						
6	0	2	8						
49	19	7	75						
56	19	9	Totals						

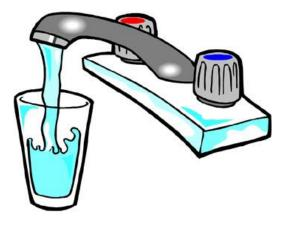
SWS Drought Experiences

- Lake Don Pedro Lake intake issues
- Cantua Creek High Cost of Water
- Orange Center Area Private Well issues

SWS Drought Experiences

 Underlying Issue:
Concept of 50 gpcd for Human Health & Safety









SWS Drought Experiences: Lake Don Pedro CSD

Issue: Lake Level Dropping Below Intake & Need to maintain environmental flows

- □ Foothill community of 3200 people, 667 sc
- □ \$1.25 M Combined funding from:
 - USDA ECWAG, DWR & SWRCB Emergency Funding
 - Moved intake via barge for temporary reprieve
 - Drilled 2 wells, another on the way
- Issues: CEQA & NEPA for entire project slowed emergency responsiveness

SWS Drought Experiences: Lake Don Pedro CSD



Lake McClure on March 24, 2015, in La Grange, California. At the time, the lake was at 7 percent of its normal capacity and residents were under mandatory 50 percent water use restrictions. The Lake is projected to run out of water in August.

SWS Drought Experiences: Cantua Creek

Issue: Unaffordable Cost of Water

- Rural, severely disadvantaged community
- 97 residences & 1 school
- □ Surface water cost increased:
 - 2013 & Prior: \$348/AF
 - 2014: increased to \$1,144/AF
 - 2015: slight decrease to \$904/AF
- Emergency grant for 2014 debt plus 2015 supply up to 50 gpcd
- Concept of 50 gpcd for health & human safety implemented

SWS Drought Experiences: Cantua Creek



Small Community Drought Experiences: Orange Center Area

Issue: Individual (Private) Wells Going Dry

- Private Well Community within a City SOI
 - 79 homes >40% dry
 - Shallow wells
 - Water Table dropped 24 feet in 3 years
- Emergency Funding Available
 - USDA ECWAG
 - City must apply on behalf of homeowners
- Needs Majority Homeowner Support
- Interim Emergency Water Tanks
 - 50 gpcd for health & human safety



CONNECT TO A

Confectar A Monthly Cost

TAIN LINE \$200K

AUG. \$900-\$1800

REQUIPED TO ABANDON

(ONNECTION COST-

A LARGER SUSTEMA

Long term

Bolution

w/ the cita

-Option to negotiat

County (Agreeni

-Guality Quantity

- Low interist rate

Small Community Drought

Experiences: Private Wells

Tip of the Iceberg!

- 2,182 Private Wells reported dry
- 2,085 are in Central San Joaquin Valley

East Porterville

- 1,600 private wells
- 40% dry (>500)
- Water tank filling station
- Portable showers
- Long term planning needed
- Nonprofit organizations critical in assisting residents



SWRCB Evaluations & Recommendations

- Evaluate source & storage capacities during sanitary surveys
- Encourage installation of flow meters on all sources & service connections
- Encourage installation of emergency interties between adjacent water systems
- Encourage systems to identify, plan & fund additional local sources of supply
- Encourage redundant sources of supply
- Consolidation with larger viable public water system (where feasible)

Contact Information



Betsy Lichti, P.E. SWRCB-Division of Drinking Water (559) 447-3485 Betsy.Lichti@waterboards.ca.gov

