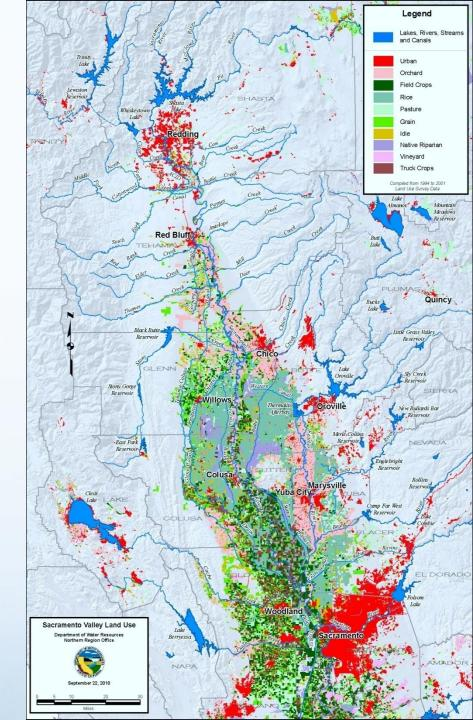
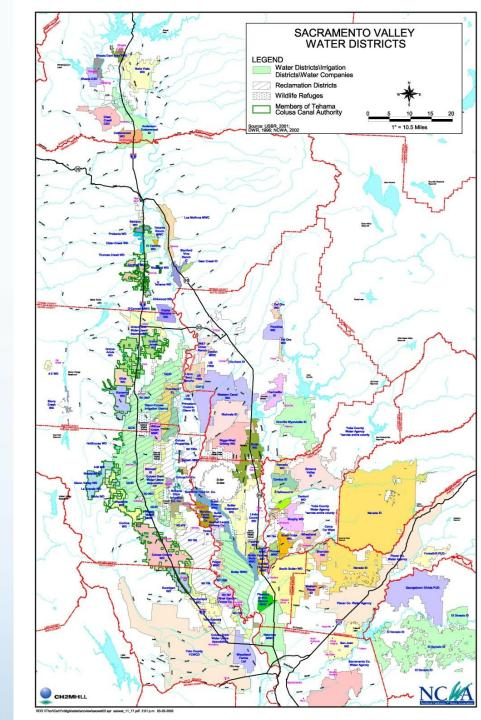


# Sacramento Valley Hydrologic Region – Land Uses

- Urban
- Agriculture
  - By crop type
- Wetlands



# Water Resources Management Entities



### Sacramento Valley Sustainability Initiative

Provide a sustainable water supply for the unique mosaic of farm lands, wildlife refuges, managed wetlands and high quality rivers and streams that support waterfowl habitat and spawning grounds for numerous fish species and the cities and rural communities that make up this special region.



### Sacramento Valley

Habitat for 50% of the threatened and endangered species in California, including the winter-run and spring-run salmon, steelhead and many other fish species.

### Sacramento Valley

Six National Wildlife Refuges, more than fifty state Wildlife Areas and other privately managed wetlands that support the annual migration of waterfowl, geese and shore birds in the Pacific Flyway. These seasonal and permanent wetlands provide 65% of the **North American Waterfowl Management** Plan objectives.




### Sacramento Valley

The small towns and rural communities that form the backbone of the region, as well as the State Capital that serves as the center of government for the State of California.






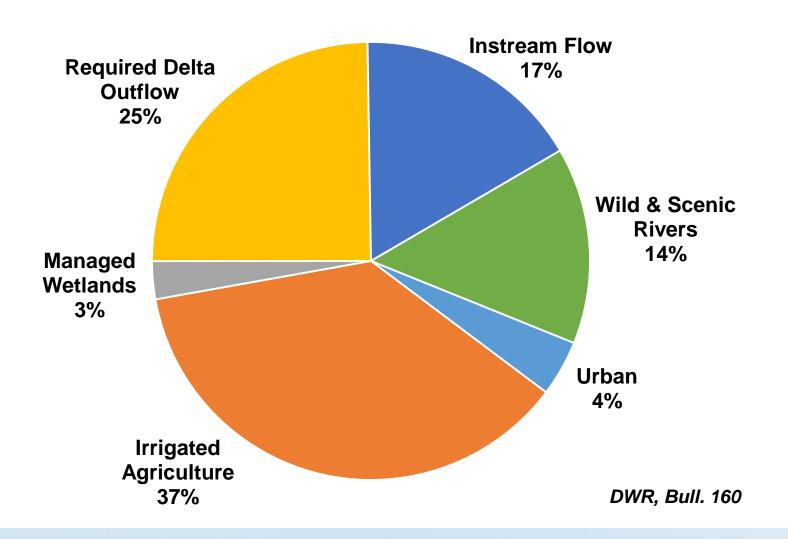
# Cornerstone for Central Valley/ State Water Projects



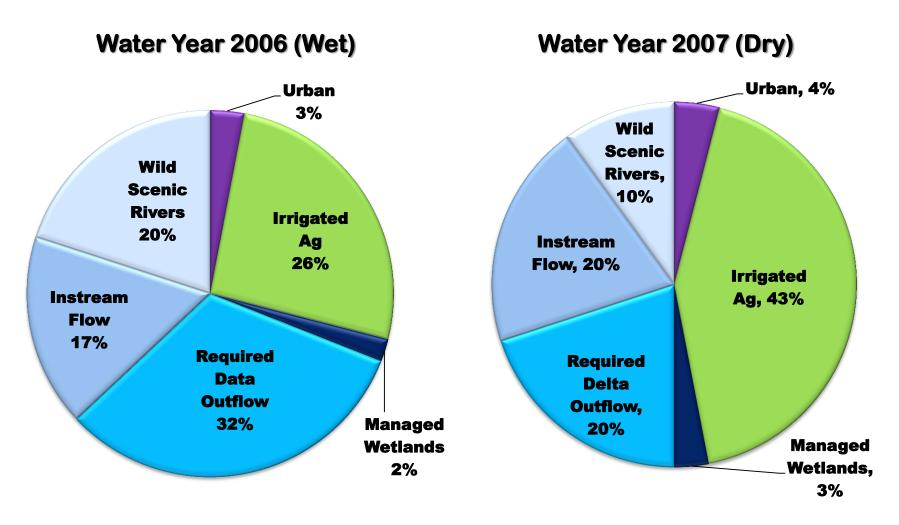
# The Context for Water Management in the Sacramento Valley



### Sacramento River Hydrologic Region Water Use

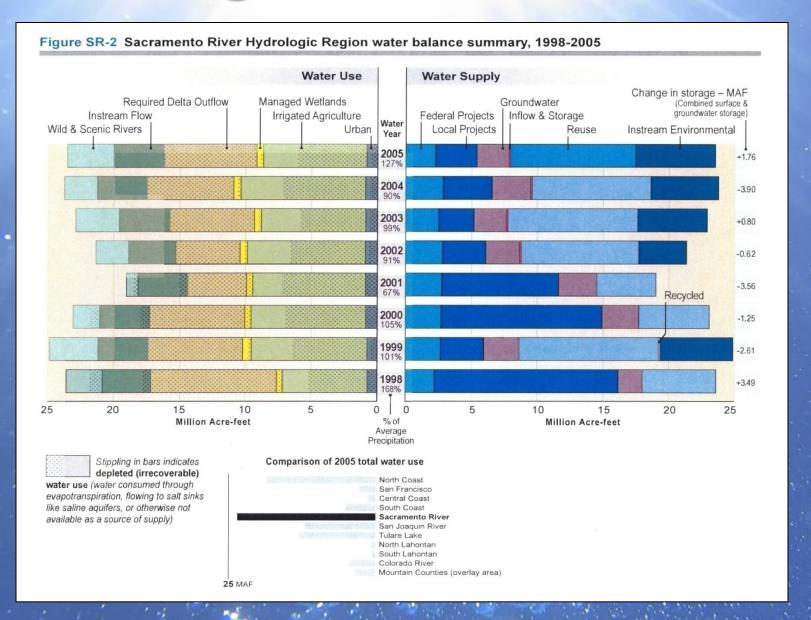


#### Sacramento Valley Applied Water Use in Wet and Dry Water Years



The charts above display applied water use in the Sacramento River Hydrologic Region for wet (2006) and dry (2007) water years. As you would expect, the increase in the percentage of applied water use for urban and irrigated agriculture is attributed to the ability of groundwater and storage to meet these applied water needs. In 2007, net groundwater extraction increased by 483,000 acre-feet and federal project releases increased by 199,000 acre-feet. Instream water supply decreased by 6,713,000 acre-feet from 2006 to 2007 (12,901,000 acre-feet in 2006 and 6,188,000 in 2007).

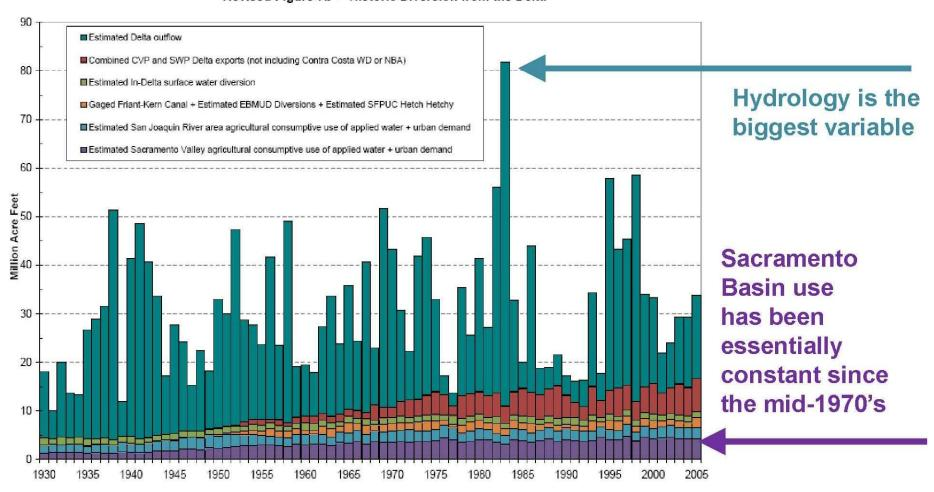
#### A Region in Balance?



#### Stable Sacramento Basin Water Use

Delta Vision Blue Ribbon Task Force (2007):

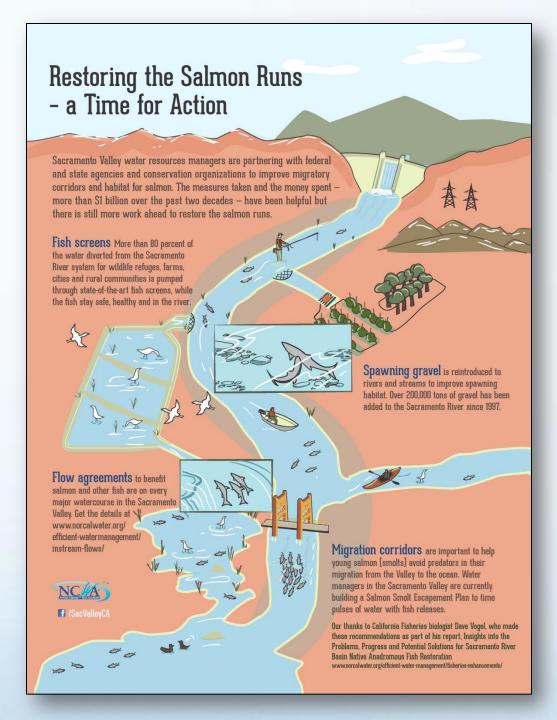
Revised Figure 7b - "Historic Diversion from the Delta"



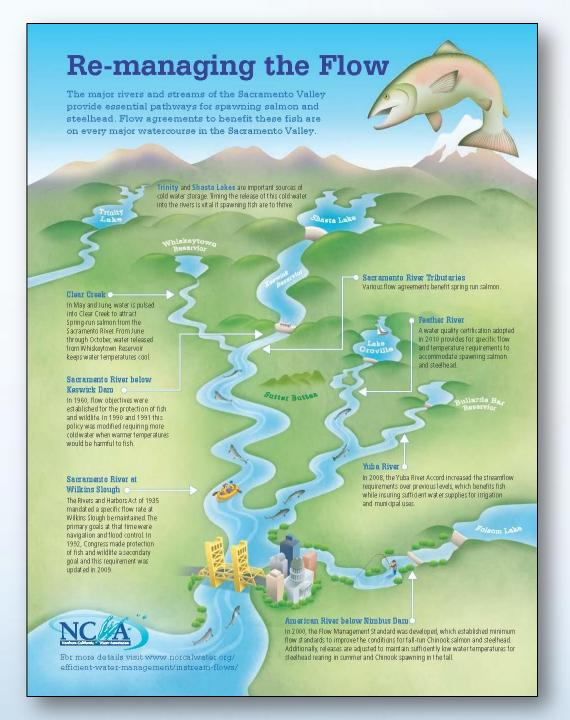
# The Context for Water Resources Management Decisions

- Hydrology of the Sacramento Valley a "flow through" system
- Goal is sustainability
- Better understand trade-offs among beneficial uses
- Only water lost is through consumption
- Timing opportunities contribute to fish passage, habitat and water quality improvements

### Restoring the Salmon Runs



## Re-Managing the Flow

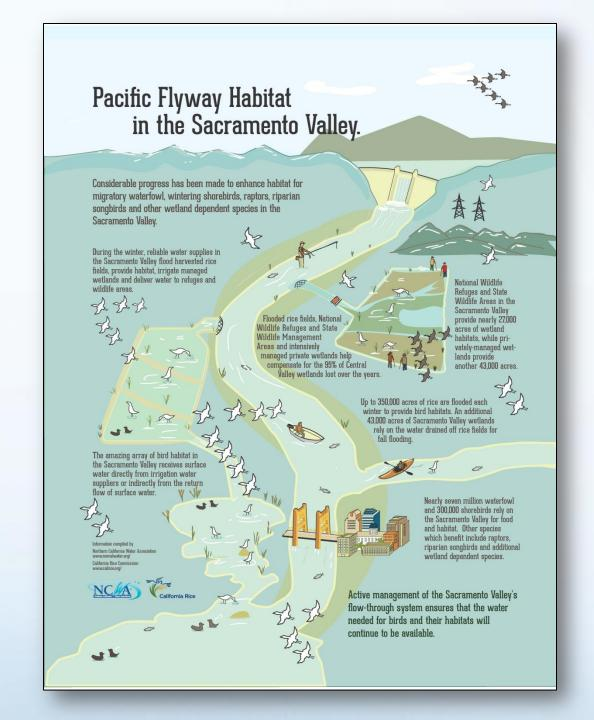


3/26/94

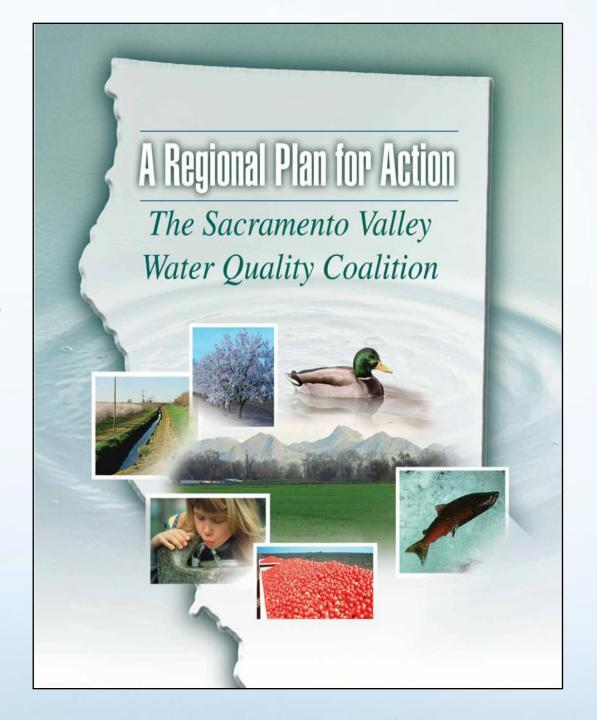
#### OTHER OPINIONS



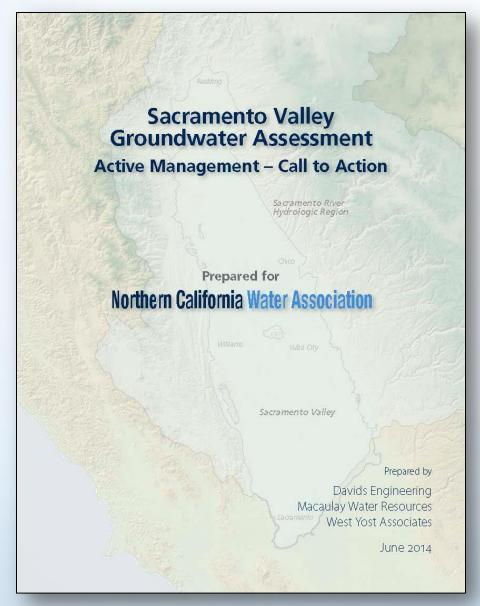
#### Pacific Flyway Habitat




# Improving Water Quality



#### **Active Groundwater Management**

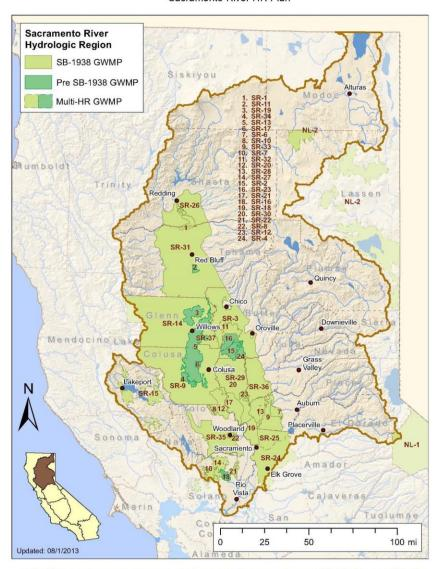




#### Local Groundwater Management

#### **CA Department of Water Resources**

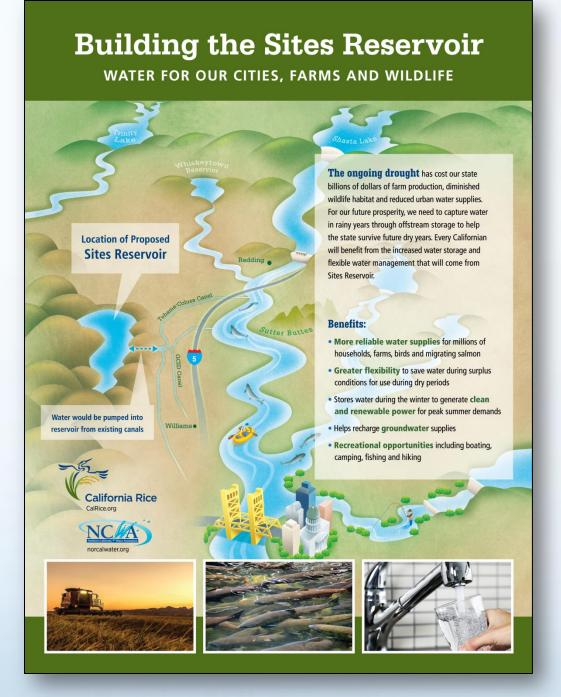
Groundwater Management Plans Sacramento River HR Plan



http://www.water.ca.gov/groundwater/groundwater management/GWM Plans inCA.cfm

http://www.water.ca.gov/groundwater/docs/GWMP/HR\_SacramentoRiver\_GWMP.pdf

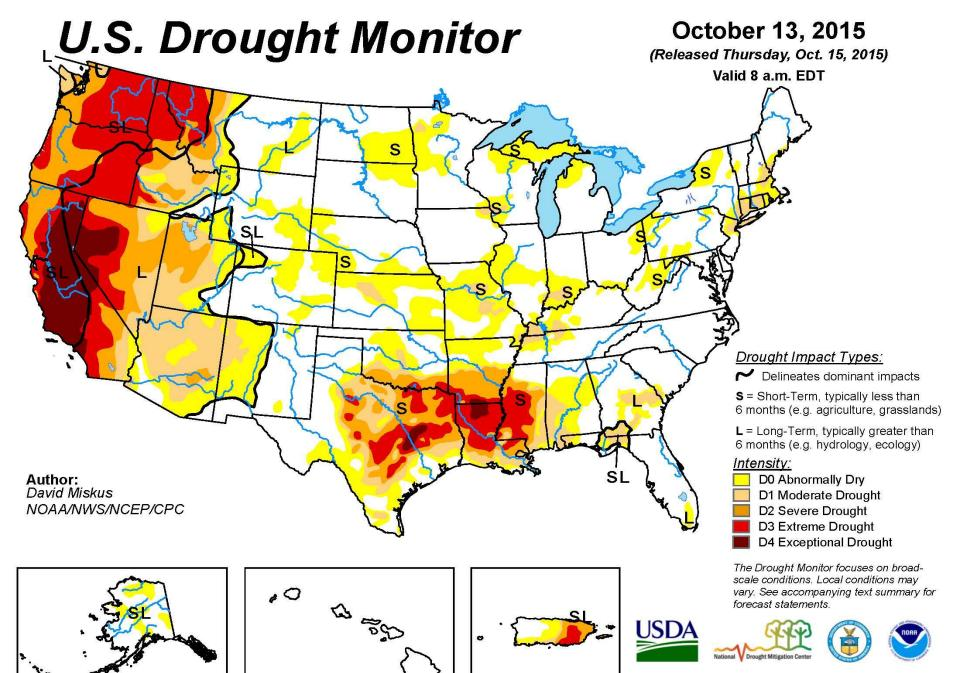
#### Sites Reservoir



### **California Water Security**

# Vote YES on Prop.1





http://droughtmonitor.unl.edu/

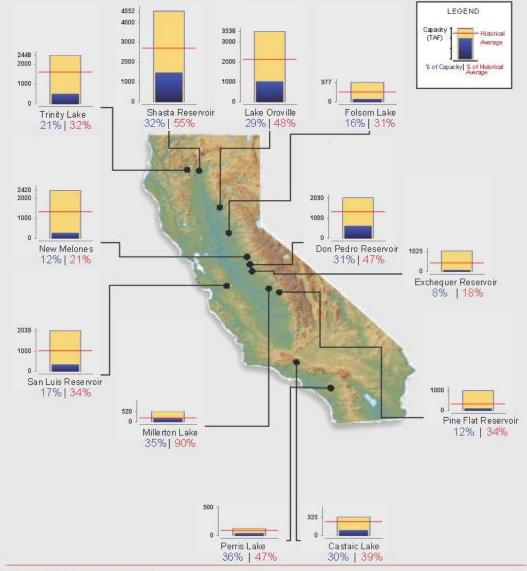
#### Current Reservoir Conditions



#### Reservoir Conditions

Ending At Midnight - October 18, 2015

#### CURRENT RESERVOIR CONDITIONS



Graph Updated 10/19/2015 11:15 AM

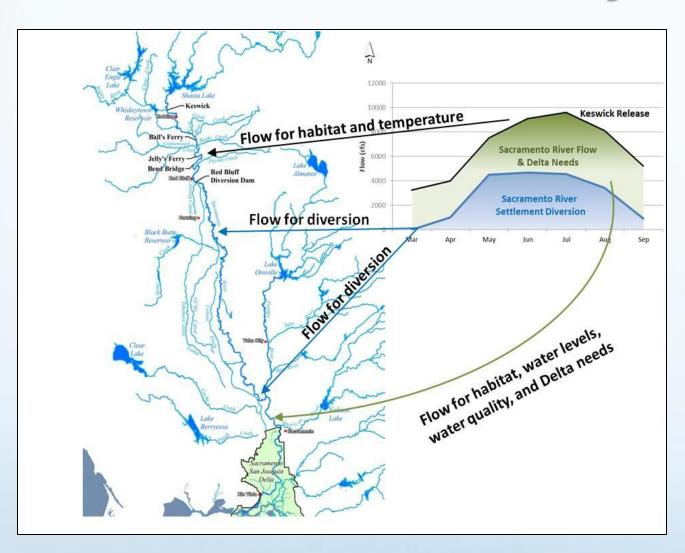
### Surface Water Allocations

#### Planning for a Dry Year in the North State

Water suppliers throughout the North State have planned for dry years in California like 2015.



# Water Serving Triple Duty in the Sacramento Valley



### Sacramento Valley Sustainability Initiative

Provide a sustainable water supply for the unique mosaic of farm lands, wildlife refuges, managed wetlands and high quality rivers and streams that support waterfowl habitat and spawning grounds for numerous fish species and the cities and rural communities that make up this special region.



### Aquafornia

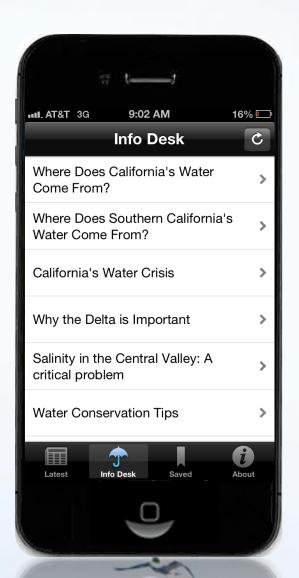


**AQUAFORNIA** 

The California Water News Blog

www.aquafornia.co





### Voices from the Valley

#### www.norcalwater.org

#### Blogs from the Valley

#### **NCWA Honors**

At NCWA's 20th Annual Meeting Joe Scalmamani and George Basye were honored with the Innovative Water Management Water Award and the Will S. Green Award.

Visit the Blogs »

#### **Featured Items**



DOWNLOAD »

Efficiency in the Sac Valley: Active Water Resources Management in a Flow-Through System.

Water Conservation &



DOWNLOAD »

Water in California's North State For more information please visit

northstatewater.org

#### David Guy's Blog

This blog explores the intersection between water, food and the environment — with a focus on the increasing challenges facing California and our efforts to manage and preserve our natural resources for present and future generations.

MORE »



AQUAFORNIA
The California Water News Blog
by the Water Education Foundation

#### Think about...

- Special nature of the region
- Highly managed system
- Integrated nature of system
- Operation of CVP/SWP
- Are we in balance?
- Partnerships
- Creativity within legal framework
- Passion for the region